

ALL CIVIL ENGINEERING FORMULA WITH ALL CONCEPTS



ANY QUERIES JUST CALL NOW 8595517959

GATE 2022

20 YEARS PREVIOUS YEAR QUESTION OF GATE WITH DETAILED EXPLANATION

Course Details

- Start 25 December 2021
- **▼ Validity** 6 Months
- Onine Classes
- **Enroll Now**

At Just **₹1999/-**

ANY QUERIES JUST CALL NOW 8595517959





UKPSC AE

RECORDED BATCH

CIVIL ENGINEERING





Install The EverExam App Now



www.everexam.org



Course Details

- Start- 4 Dec 2021
- Validity- 7 Months
- Enroll Now



Offer Valid For Only 2 Days



8595517959, 7827455078

CIVIL ENGINEERING ALL FORMULA REVISION VOD BATCH

Start-19 Oct 2021 Validity-5 Months

Enroll Now

At Just 5 9 9 /-







UKESCAE

THEORY BATCH

Enroll Now

- Start- 25 Sep 2021
- Duration-250+Hours
- Validity- Till The Exam

30ffer 799/-1000/-



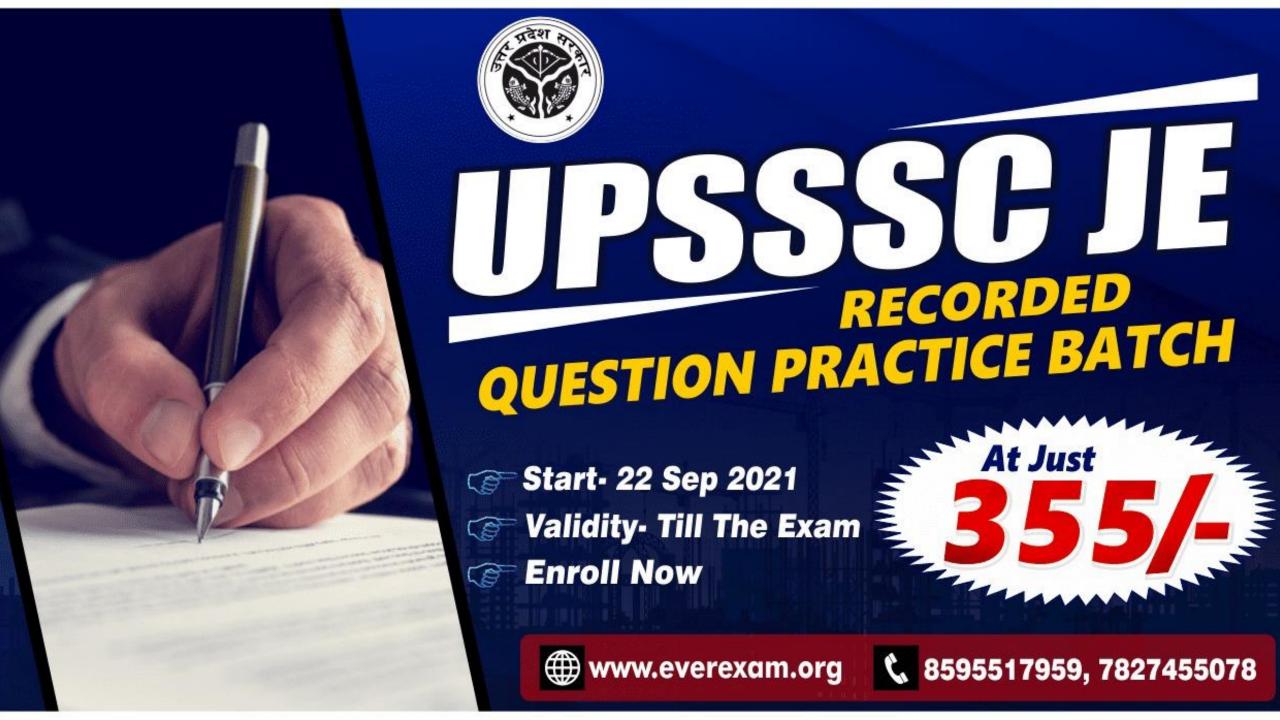


MAINS CONVENTIONAL

- Start- 25 Sep 2021
- **Duration-250-300 Hours**
- Validity- Till The Exam







34512 - Crash Course -

- >> 150+ HRS
- > Start 15 August 2021
- > Validity Till The Exam

At Just







GPSGAE 2021 - Crash Course-









ANY QUERIES JUST CALL NOW 8595517959

www.everexam.org



UPPSC AE -RECORDED BATCH-

- **START 14 AUGUST 2021**
- **VALIDITY TILL THE EXAM**
- **DURATION 250+ HOURS**
- S ENROLL NOW

At Just

1491/-





JEPRE 2021 **Civil Engineering**

- Start Date 15 June 2021
- **Duration 400+hours**
- **→ Validity 6 Months**
- Live Online Classes











CRASH COURSE

START VALIDITY
10 AUGUST 2021 TILL THE EXAM

At Just

DURATION 120+HOURS

ANY QUERIES JUST CALL NOW 8595517959



RECORDED BATCH

START 29 JULY 2021

VALIDITY **TILL THE EXAM**

DURATION 400+HOURS At Just

DOWNLOAD EVEREXAM APP







For Any Query Call – 8595517959 | Website – everexam.org

Daily Class - 7:00 PM

Q:1) In Engineering projects on large scale such as bridges dam, highway surveying used. For establishing control point for plane survey surveying is carried out by depth of national survey of India.

A: Geodetic and plane surveying

B: Plane surveying & Geodetic surveying

C: Hydrographic and preliminary surveying

D: None of these



For Any Query Call – 8595517959 | Website – everexam.org

Daily Class - 7:00 PM

Q: 2) Difference in length of an arc and its subtended chord on earth's surface for a distance of 18.2 km is-

A: 10 mm

B: 15 mm

C: 22 mm

D: 100 mm



For Any Query Call – 8595517959 | Website – everexam.org

Daily Class - 7:00 PM

Q:3) What is definition of least count 8 for vernier?

A: IS equal to difference in length of one division of the vernier scale and one division of main scale.

B: IS equal to difference in length of one division of the main scale and one division of vernier scale

C: Minimum of a & b

D: None of these



For Any Query Call – 8595517959 | Website – everexam.org

Daily Class - 7:00 PM

Q:4) _____ scale is used to measure or constrict angle when a protractor is not available.

A: Diagonal scale

B: Vernier scale

C: Plain scale

D: Chard scale



For Any Query Call – 8595517959 | Website – everexam.org

Daily Class - 7:00 PM

Q:5) Determine the number of divisions required on the vernier scale, if it is combined with the main scale of least count 0.5 mm. The least count of the combination required is 0.05 mm for the direct vernier.

A: 0.025

B: 0.1

C:1

D: 10



For Any Query Call – 8595517959 | Website – everexam.org

Daily Class - 7:00 PM

Q: 6) (2n-1) division on the main scale are equal to n division on the vernier in

A: Extended vernier

B: Retrograde vernier

C: Double vernier

D: Direct vernier



For Any Query Call – 8595517959 | Website – everexam.org

Daily Class - 7:00 PM

Q: 7) There are the properties of spherical triangle which of the following is incorrect or not follow these properties?

A : Any angles is less than two right angle or π or 180°

B : The sum of three angles is more than six right angles or 3π or 540° and less than less than two right angle or π or 180°

C: The sum of any two sides is greater than the third

D: None of these



For Any Query Call – 8595517959 | Website – everexam.org

Daily Class - 7:00 PM

Q:8) With an increase in the denominator of the representative fraction, the scale of the map will

A: Decrease

B: Either decrease or increase

C: Increase

D: Remain same



For Any Query Call – 8595517959 | Website – everexam.org

Daily Class - 7:00 PM

Q:9) What is the common scale adopted in the from of a representative fraction for the forest map?

A: 1/10000

B: 1/100

C: 1/25000

D: 1/1000



For Any Query Call – 8595517959 | Website – everexam.org

Daily Class - 7:00 PM

Q: 10) Central road research institute established in year

A:1950

B: 1967

C: 1952

D: 1934



For Any Query Call – 8595517959 | Website – everexam.org

Daily Class - 7:00 PM

Q: 11) A method usually adopted to contour rough mountainous region is:

A: Tacheometry

B: Chain and level

C: Plane table

D: Chain and compass



For Any Query Call – 8595517959 | Website – everexam.org

Daily Class - 7:00 PM

Q:12) _____ Instrument that work on the same principle as optical square which has two reflecting surface with fixed angle 45o.

A: Optical square method

B: Prism square method

C: Both

D: None of these



For Any Query Call – 8595517959 | Website – everexam.org

Daily Class - 7:00 PM

Q: 13) The limiting length of an offset does not depend upon

A: Accuracy of the work

B: Method of setting out perpendiculars

C: Scale of plotting

D: Indefinite feature to be surveyed



For Any Query Call – 8595517959 | Website – everexam.org

Daily Class - 7:00 PM

Q: 14) In which of the following types of chain are incorrectly matched.

A: Engineer's chain – 100ft long (100 link)

B: Gunter's chain – 66 ft long (100 link)

C: Revenue chain – 33 ft long (10 link)

D: 1 Mile = 80 × Cruter's chain



For Any Query Call – 8595517959 | Website – everexam.org

Daily Class - 7:00 PM

Q: 15) Open cross staff & French X staff both are used for set out at right angle which of them is more accurate,

A: Open cross staff

B: French cross staff

C: Both are equally aureate

D: None of the above



For Any Query Call – 8595517959 | Website – everexam.org

Daily Class - 7:00 PM

Q: 16) The distance between two brass rings in a surveyor's chain is

A: 20 cm

B: 40 cm

C: 75 cm

D:1 m



For Any Query Call – 8595517959 | Website – everexam.org

Daily Class - 7:00 PM

Q:17) The horizontal distance can be found by applying hypotenusal allowance it is the _____ method of chaining on the sloping ground

A: Direct method

B: Stepping method

C: Indirect method

D: Both stepping method & hypotenusal

method



For Any Query Call – 8595517959 | Website – everexam.org

Daily Class - 7:00 PM

Q:18) _____ is the deviation of the observed value from the most probable value

A: Permissible error

B: Residual error

C: Expected error

D: Safe error



For Any Query Call – 8595517959 | Website – everexam.org

Daily Class - 7:00 PM

Q: 19) Error due to sag & slope is

A: Compensating error

B: Cumulative error

C: Both

D: None of these



For Any Query Call – 8595517959 | Website – everexam.org

Daily Class - 7:00 PM

Q: 20) Permissible limits of error in chaining for measurement on rough or hilly ground is _____.

A:1:2000

B:1:1000

C:1:500

D:1:250



For Any Query Call – 8595517959 | Website – everexam.org

Daily Class - 7:00 PM

Q: 21) In chain survey execution, the first step taken is _____

A: Reference sketches

B: Marking stations

C: Running survey line

D: Reconnaissance



For Any Query Call – 8595517959 | Website – everexam.org

Daily Class - 7:00 PM

Q: 22) For taking offsets with an optical square in the right hand side of the chain line it is held

A: By right hand upside down

B: By left hand upright

C: By right hand upright

D: By left hand upside down



For Any Query Call – 8595517959 | Website – everexam.org

Daily Class - 7:00 PM

Q: 23) The distance between steps for measuring down hill to obtain better accuracy _____

A: Decreases with decrease of slope

B: Increase with increase of slope

C: Decrease with increase of slope

D: Decrease with decrease of weight of the chain.



For Any Query Call – 8595517959 | Website – everexam.org

Daily Class - 7:00 PM

Q: 24) If the chain line which runs along N-S direction is horizontal and the ground in E-W direction is sloping, then -

A: It is possible to set offsets correctly on east side

B: It is possible to set offsets correctly on east side

C: It is not possible to set offsets correctly on west side

D: It is possible to set offsets correctly on both sides



For Any Query Call – 8595517959 | Website – everexam.org

Daily Class - 7:00 PM

Q: 25) These are the properties of steel tape which of the following in incorrect about steel tape.

A: Made up of steel or stainless steel strips

B: Available in length of 1-50 m

C: Width of 6-10 mm

D: Steel tapes can be used in ground with vegetation and weeds.



For Any Query Call – 8595517959 | Website – everexam.org

Daily Class - 7:00 PM

- Q: 26) Which one is the CORRECT option fir the cumulative errors?
- 1. It decreases with an increased in measurement.
- 2. It is directly proportional to the length of the line.
- 3. It may be positive or negative
- 4. It is inversely proportional to the length of the line.

A: 1, 3 and 4 B: 1 and 3

C: 2 and 3 D: Only 2



For Any Query Call – 8595517959 | Website – everexam.org

Daily Class - 7:00 PM

- Q: 27) Maximum length of the offset depends upon
- 1. Scale of plotting
- 2. Possible error in direction and length
- 3. Accuracy desired

A: Only 1

B:2&3

C:1&2

D: 1, 2 and 3



For Any Query Call – 8595517959 | Website – everexam.org

Daily Class - 7:00 PM

Q: 28) Degree of accuracy for pacing (pedometer) is _____

A:
$$\frac{1}{100} - \frac{1}{200}$$
B: $\frac{1}{250} - \frac{1}{1000}$
C: $\frac{1}{2000} - \frac{1}{20,000}$
D: $\frac{1}{20,000} - \frac{1}{1000,000}$



For Any Query Call – 8595517959 | Website – everexam.org

Daily Class - 7:00 PM

Q: 29) Gunter's chain is _____m long.

A: 21.12

B: 20.12

C: 22.12

D: 23.12



For Any Query Call – 8595517959 | Website – everexam.org

Daily Class - 7:00 PM

Q:30) A 30 m tape was tested before a survey and found to have a length of 29.93 m. If the length of a line measured with this tape is 270 m, find the true length of the line.

A: 272.23 m

B: 273.99 m

C: 269.37 m

D: 274.18 m



For Any Query Call – 8595517959 | Website – everexam.org

Daily Class - 7:00 PM

Q:31) When levelling is done at a busy construction site, what does the hand signal "Extension of arm horizontally and moving hand downward?

A: Move to my left

B: Raise height of peg or staff

C: Lower height of peg or staff

D: Return to me



For Any Query Call – 8595517959 | Website – everexam.org

Daily Class - 7:00 PM

Q: 32) The correction due to wrong alignment of the tape:

A: Depends upon whether the alignment is wrong to the right or left of the life

B: Is always positive

C: Can be positive or negative

D: Is always negative



For Any Query Call – 8595517959 | Website – everexam.org

Daily Class - 7:00 PM

Q:33) If h is the difference in level between end points separated by I, then the slope correction is $\frac{h^2}{2l} + \frac{h^4}{8l^3}$. The second term may be neglected if the value of h in a 20 m distance is less than

A: $\frac{1}{2}$ m

B:1 m

C: 2 m

D:3 m



For Any Query Call – 8595517959 | Website – everexam.org

Daily Class - 7:00 PM

Q: 34) Pick up the correct statement from the following.

A: The eyepiece plays no part in defining the line of sight

B: The diaphragm plays no part in defining the line of sight

C: The optical centre of the objective plays no part in defining the line of sight

D: None of these



For Any Query Call – 8595517959 | Website – everexam.org

Daily Class - 7:00 PM

Q: 35) The radius of curvature of the arc of the bubble tube is generally kept

A:10 m

B: 25 m

C: 50 m

D: 100 m



For Any Query Call – 8595517959 | Website – everexam.org

Daily Class - 7:00 PM

Q: 36) Pick up the correct statement from the following:

A: The tangent screw enables to give small movement under conditions of smooth and positive control

B: Standing on the tripod is the levelling head or trib arch

C: The levelling screws arch are used to tilt instrument so that its rotation axis is truly vertical

D: All the above



For Any Query Call – 8595517959 | Website – everexam.org

Daily Class - 7:00 PM

Q:37) One of the Lehmann's rules of plane tabling, is

A: Location of the instrument station is always distant from each of the three rays from the known points in proportion to their distances

B: When looking in the direction of each of the given points, the instrument station will be on the right side of one and left side of the other ray

C: When the instrument station is outside the circumscribing circle its location is always on the opposite side of the ray to the most distant point as the inter-section of the other two rays

D: None of these



For Any Query Call – 8595517959 | Website – everexam.org

Daily Class - 7:00 PM

Q: 38) Closed contours of decreasing values towards their centre, represent

A: A hill

B: A depression

C: A saddle or pass

D: A river bed



For Any Query Call – 8595517959 | Website – everexam.org

Daily Class - 7:00 PM

Q:39) If a 30 m chain diverges through a perpendicular distance d from its correct alignment, the error in length, is

$$A:\frac{d^2}{60}m$$

B:
$$\frac{d^2}{30}$$
m

$$C: \frac{d}{30}m$$

$$D:\frac{d}{20}m$$



For Any Query Call – 8595517959 | Website – everexam.org

Daily Class - 7:00 PM

Q: 40) The 'fix' of a plane table station with three known points, is bad if the plane table station lies

A: In the great triangle

B: Outside the great triangle

C: On the circumference of the circumscribing circle

D: None of these



For Any Query Call – 8595517959 | Website – everexam.org

Daily Class - 7:00 PM

Q:41) In quadrantal bearing system, back bearing of a line may be obtained from its forward bearing, by

A: Adding 180°, if the given bearing is less than 180°

B: Subtracting 180°, if the given bearing, is more than 180°

C: Changing the cardinal points, i.e. substituting N for S and E for W and viceversa

D: None of these



For Any Query Call – 8595517959 | Website – everexam.org

Daily Class - 7:00 PM

Q: 42) Pick up the correct statement from the following:

A: The theodolite in which telescope can be rotated in vertical plane is called a transit

B: When the vertical circle is to the left of the telescope during observation, it is called to be in left face

C: When the vertical circle is to the telescope during observation, it is called to be in right face

D: All the above



For Any Query Call – 8595517959 | Website – everexam.org

Daily Class - 7:00 PM

Q: 43) The most reliable method of plotting a theodolite traverse, is

A: By consecutive co-ordinates of each station

B: By independent co-ordinates of each station

C: By plotting included angles and scaling off each traverse leg

D: By the tangent method of plotting



For Any Query Call – 8595517959 | Website – everexam.org

Daily Class - 7:00 PM

Q:44) If the radius of a simple curve is R, the length of the chord for calculating offsets by the method of chords produced, should not exceed.

A:R/10

B: R/15

C: R/20

D: R/25



For Any Query Call – 8595517959 | Website – everexam.org

Daily Class - 7:00 PM

Q: 45) The sensitiveness of a level tube decreases if

A: Radius of curvature of its inner surface is increased

B: Diameter of the tube bubble is increased

C: Length of the vapour bubble is increased

D: Both viscosity and surface tension are increased.



For Any Query Call – 8595517959 | Website – everexam.org

Daily Class - 7:00 PM

Q:46) Pantagraph is used for

A: Measuring distances

B: Measuring areas

C: Enlarging or reducing planes

D: Setting out right angles



For Any Query Call – 8595517959 | Website – everexam.org

Daily Class - 7:00 PM

Q:47) If the angular measurements of a traverse are more precise than its linear measurements, balancing of the traverse, is done by

A: Bowditch's rule

B: Transit rule

C: Empirical rule

D: All of the above



For Any Query Call – 8595517959 | Website – everexam.org

Daily Class - 7:00 PM

Q:48) If the rate of gain of radial acceleration is 0.3 m per sec3 and full centrifugal ratio is developed. On the curve the ratio of the length of the transition curve of same radius on road and railway, is

A: 2.828

B: 3.828

C: 1.828

D: 0.828



For Any Query Call – 8595517959 | Website – everexam.org

Daily Class - 7:00 PM

Q:49) Let angular value of one graduation of a tube of length x be φ seconds and R be the radius of its internal curved surface, then

A:
$$\varphi = \frac{X}{206265 R}$$

B:
$$\varphi = \frac{R}{206265 X}$$

$$C: \varphi = \frac{206265}{x.R}$$

$$D: \varphi = \frac{x.R}{206265}$$



For Any Query Call – 8595517959 | Website – everexam.org

Daily Class - 7:00 PM

Q:50) The diaphragm of a stadia theodolite is fitted with two additional

A: Horizontal hairs

B: Vertical hairs

C: Horizontal and two vertical hairs

D: None of these



For Any Query Call – 8595517959 | Website – everexam.org

Daily Class - 7:00 PM

Q:51) A tape of length I and weight W kg/m is suspended at its ends with a pull of P kg, the sag correction is

$$A:\frac{l^3W^2}{24p^2}$$

$$\mathsf{B}:\frac{l^2W^3}{24p^2}$$

$$\mathsf{C}:\frac{l^2W^2}{24p^3}$$

$$\mathsf{D}: \frac{lW^2}{24P}$$



For Any Query Call – 8595517959 | Website – everexam.org

Daily Class - 7:00 PM

Q:52) The operation of making the algebraic sum of latitudes and departures of a closed traverse, each equal to zero, is known

A: Balancing the sights

B: Balancing the departures

C: Balancing the latitudes

D: Balancing the traverse



For Any Query Call – 8595517959 | Website – everexam.org

Daily Class - 7:00 PM

Q:53) Orientation of a plane table by solving two point problem is only adopted when

A: Saving of time is a main factor

B: Better accuracy is a main factor

C: Given points are inaccessible

D: None of these



For Any Query Call – 8595517959 | Website – everexam.org

Daily Class - 7:00 PM

Q:54) The best method of interpolation of contours, is by

A: estimation

B: Graphical means

C: Computation

D: All of these



For Any Query Call – 8595517959 | Website – everexam.org

Daily Class - 7:00 PM

Q:55) The conventional sign shown in below figure represents a

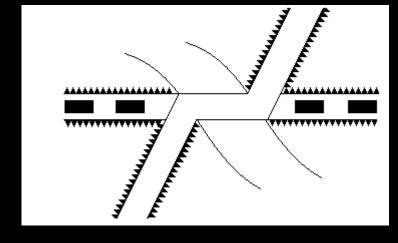
A: Bridge carrying railway below road

B: Bridge carrying road below railway

C: Bridge carrying road and railway at the

same level

D: A level crossing





For Any Query Call – 8595517959 | Website – everexam.org

Daily Class - 7:00 PM

Q: 56) Measuring with a 30 m chain, 0.01 m too short, introduces

A: Positive compensating error

B: Negative compensating error

C: Positive cumulative error

D: Negative cumulative error



For Any Query Call – 8595517959 | Website – everexam.org

Daily Class - 7:00 PM

Q: 57) The vertical angle between longitudinal axis of a freely suspended magnetic needle and a horizonal line at its pivot, is known

A: Declination

B: Azimuth

C: Dip

D: Bearing



For Any Query Call – 8595517959 | Website – everexam.org

Daily Class - 7:00 PM

Q: 58) Cross hairs in surveying telescopes, are fitted

A: In the objective glass

B: At the centre of the telescope

C: At the optical centre of the eye piece

D: In front of the eye piece.



For Any Query Call - 8595517959 | Website - everexam.org

Daily Class - 7:00 PM

Q:59) Probable systematic error in precise levelling as recommended by international geodetic association should not exceed

(Where k is in kilometers)

$$A:\pm 0.1\sqrt{k}$$
 mm

$$B:\pm 0.2 \sqrt{k}$$
 mm

$$C:\pm 0.1\sqrt{k}$$

$$D: 0.2 \sqrt{k} \text{ mm}$$



Result: SSC JE 2019

Selected Candidates For DV From EverExam 100 + SELECTION











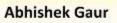












Swaraj Chauhan

Pankaj Gupta

Vaibhav Sharma

Randhir Das

Udayveer

Yuresh Singh

Saurabh

Ranvir Kumar

Mohd Zaid Raza Khan



Tarique Akhter Deepak Yadav



Vikas Kumar Singh



Mohammad Adnan



Suraj Singh



Arpit Verma



Saguna Chaudhary



Aman Verma



Manu Goel



Abhinandan Dubey Many More

Install The EverExam App Now





